

Das ist eine digitale Ausgabe von / This is a digital edition of

Antolín, Ferran – Sabanov, Amalia – Soteras, Raül – Dimitrijević, Vesna M. – Naumov, Goce

Prilep, North Macedonia. House taskscapes in the Early Neolithic of the Pelagonia Valley: micro-refuse analyses. First results of the Campaign 2019

aus / from

e-Forschungsberichte des Deutschen Archäologischen Instituts, 2021-2, § 1-15

DOI: https://doi.org/10.34780/81da-4u1g

Herausgebende Institution / Publisher: Deutsches Archäologisches Institut

Copyright (Digital Edition) © 2021 Deutsches Archäologisches Institut Deutsches Archäologisches Institut, Zentrale, Podbielskiallee 69–71, 14195 Berlin, Tel: +49 30 187711-0 Email: info@dainst.de | Web: https://www.dainst.org

Nutzungsbedingungen: Mit dem Herunterladen erkennen Sie die Nutzungsbedingungen (https://publications.dainst.org/terms-of-use) von iDAI.publications an. Sofern in dem Dokument nichts anderes ausdrücklich vermerkt ist, gelten folgende Nutzungsbedingungen: Die Nutzung der Inhalte ist ausschließlich privaten Nutzerinnen / Nutzern für den eigenen wissenschaftlichen und sonstigen privaten Gebrauch gestattet. Sämtliche Texte, Bilder und sonstige Inhalte in diesem Dokument unterliegen dem Schutz des Urheberrechts gemäß dem Urheberrechtsgesetz der Bundesrepublik Deutschland. Die Inhalte können von Ihnen nur dann genutzt und vervielfältigt werden, wenn Ihnen dies im Einzelfall durch den Rechteinhaber oder die Schrankenregelungen des Urheberrechts gestattet ist. Jede Art der Nutzung zu gewerblichen Zwecken ist untersagt. Zu den Möglichkeiten einer Lizensierung von Nutzungsrechten wenden Sie sich bitte direkt an die verantwortlichen Herausgeberinnen/Herausgeber der entsprechenden Publikationsorgane oder an die Online-Redaktion des Deutschen Archäologischen Instituts (info@dainst.de). Etwaige davon abweichende Lizenzbedingungen sind im Abbildungsnachweis vermerkt.

Terms of use: By downloading you accept the terms of use (https://publications.dainst.org/terms-of-use) of iDAI.publications. Unless otherwise stated in the document, the following terms of use are applicable: All materials including texts, articles, images and other content contained in this document are subject to the German copyright. The contents are for personal use only and may only be reproduced or made accessible to third parties if you have gained permission from the copyright owner. Any form of commercial use is expressly prohibited. When seeking the granting of licenses of use or permission to reproduce any kind of material please contact the responsible editors of the publications or contact the Deutsches Archäologisches Institut (info@dainst.de). Any deviating terms of use are indicated in the credits.



Financial Support: German Archaeological Institute; University of Basel; Ministry of Culture of North Macedonia; Ministry of Education; Science and Technological Development of the Republic of Serbia.

Head of project: F. Antolín, G. Naumov.

PRILEP, NORTH MACEDONIA House taskscapes in the Early Neolithic of the Pelagonia Valley: micro-refuse analyses



First results of the Campaign 2019 **Head Office of the German Archaeological Institute** by Ferran Antolín, Vesna Dimitrijević, Goce Naumov, Amalia Sabanov and Raül Soteras

e-FORSCHUNGSBERICHTE DES DAI 2021 · Faszikel 2

Im Sommer 2019 wurden an archäologischen Fundplätzen im Pelagonia-Tal (Nordmazedonien) neue Forschungsarbeiten durchgeführt, die die systematische Sammlung von Sedimentproben, ihre Behandlung mit der Halbflotationsmethode, die Gewinnung von Mikroresten und ihre anschließende Analyse umfassen. Drei frühneolithische (ca. 6000–5800 v. Chr.) Fundstellen werden untersucht und verglichen, wobei der Schwerpunkt auf archäobotanischem Material, aber auch auf anderen ökologischen und paläoökonomischen Beweisen liegt. In diesem Beitrag werden die angewandte Methodik und die ersten Ergebnisse einer Reihe von Proben (deren Analysen 2021 abgeschlossen wurden) aus der Kampagne 2019 am Standort Vrbjanska Čuka vorgestellt. Ziel ist es, das Potenzial der Mikrorestanalyse von Proben aus Hauskontexten aufzuzeigen.

New research, which involves the systematic collection of sediment samples, their treatment with the wash-over method, extraction of micro-refuse, and their subsequent analysis, started being implemented at archaeological sites

in the Pelagonia Valley (North Macedonia) in the summer of 2019. Three Early Neolithic (ca. 6000–5800 cal BC) sites are being investigated and compared, with a focus on archaeobotanical materials, but also on other environmental and palaeoeconomic evidence. This paper presents the methodology applied and the first results from a series of samples (those for which the analyses were completed in 2021) from the 2019 campaign at the site of Vrbjanska Čuka. The goal is to illustrate the potential of micro-refuse analysis of samples coming from house contexts.

- 1 The study of the evolution of productive and reproductive strategies in Marxist terminology – at a household scale can explain general processes of socioeconomic change [1]. Tell-site archaeology has proven to yield highquality information in this regard [2]. This project focuses on the Pelagonia Valley, 150 km away from the Greek Thessalian Plain, one of the first focus areas of neolithisation in continental Europe.
- The Pelagonia basin is a large karst polje of 60 x 10–15 km [3], currently consisting of a large and fertile plain of ca. 2000 km² at around 650 m above sea level (asl). It is filled by alluvial deposits, brought by the river Crna Reka and its tributaries [4]. The climate is continental and considerably wet (ca. 900 mm of annual precipitation). This territory might have been uninhabited or thinly inhabited during the Mesolithic [5], and it could have been an optimal route northward, possibly in a second wave of Neolithisation, since current dates set the onset of farming around 6000 BC in the area [6].
- 3 Different types of settlements have been defined for the Neolithic in North Macedonia ⁷: tell sites, flat sites in the lowlands, hill sites, and piledwellings [7]. This is quite a unique diversity that implies different relationships with the environment. The most common settlements of early farmers consist of houses of mudbrick or wattle and daub, usually of 4 to 10 m length. Multiple superimposed houses are found, often with plastered floors and *in situ* preserved ovens and grinding equipment. The fact that some of the constructions in tell sites seem to be intentionally burnt has raised the attention of many scholars, who discuss the social meaning behind it [8].





- 1 Sites being investigated (red dots) by the German Archaeological Institute in collaboration with the University of Basel, the University of Belgrade and the Center for Prehistoric Research in North Macedonia. (Map: adapted by Ferran Antolín from Antolín et al. 2020)
- 2 Sieving work being performed at the Museum of Prilep (Prilep, Macedonia) during Summer 2019. (Foto: Ferran Antolín)

Evidence for farming is recognized and gathered by archaeobotanical, archaeozoological and sickle tool investigations performed at early Neolithic sites in the area [9].

The study of activities which took place inside the houses has brought 4 new insights into the narrative of the Neolithic [10]. A reliable indoor activity reconstruction at the sites of our study area has not been possible with the applied field methods to date [11]. In this project, we attempt to overcome this void by undertaking micro-refuse analysis [12], namely, the study of small anthropogenic remains found in sediment samples which are normally sieved for archaeobiological analyses. Despite regular cleaning of house floors and the apparent lack of artefacts in the excavated deposits, smallsized remains often remained trapped in them. These remains give information about waste behaviour, which is of great importance for the assessment of structured deposits in archaeology [13]. Micro-refuse analysis could provide a completely new insight following an innovative integrated microcontextual approach. This methodology will be applied at three early Neolithic sites in the Pelagonia Valley: Vrbjanska Čuka, Veluška Tumba and Vlaho (Fig. 1). This report, nevertheless, only concerns a few samples from Vrbjanska Čuka, which were studied in 2021 in an interdisciplinary fashion, as an example of the potential for this kind of analysis at a first evaluation stage.

Sample treatment and analysis

⁵ The volume of sediment was measured in a dry state prior to sieving with calibrated buckets or jugs, depending on the volume of the sample (often ca. 10 litres of sediment). This information is essential to allow comparisons between samples of different volumes (in such case, the density of remains per litre of sieved sediment can be the unit of comparison). Before sieving, all the samples were soaked, and four were frozen and then thawed to make the earth clumps disintegrate without breaking them mechanically [14] which could crumble the charred remains. For treating the samples, the wash-over method [15] was used (Fig. 2). This technique requires gentle disintegration of the soil in a plastic bowl with water, which then lets the charred

organic components be separated by flotation. The charred contents are poured over a column of sieves with different mesh sizes which separates them. These later make up the organic (light) fraction of 2 mm and 0,35 mm. The same procedure is repeated until the remaining sediment in the bowl is devoid of all the charred material and only the mineral components remain. This makes up the inorganic (heavy) fraction and is divided into 8 mm, 2 mm, and 1 mm fractions. The sieving station of IPAS (University of Basel) was transported to the site for this purpose.

The sieved fractions are dried and their volume is measured. This can 6 later be used to observe differences between the samples in terms of the amount of mineral or organic remains or to compare the volume of the different fractions. For the analysis of the heavy fraction of the larger samples subsampling was needed. It was conducted by using the grid system [16] where the whole fraction is spread equally on a surface and then divided into squares of the same size. Afterwards, the same amount is taken from each square in order to have a random subsample. For the 2 mm fraction 30 to 40 ml were taken, and 5 to 8 ml for the 1 mm. The daub remains in the subsample were divided from natural inorganic components and then its volume was measured. The rest of the sample was screened for the remaining plant macroremains, bone and shell fragments and artefacts. All the bone, shell, and plant remains as well as artifacts of various materials are separated and counted. For large light fractions, the same type of subsampling can be conducted. In rich samples ca. 4 to 5 ml of the 0.35 mm fraction were enough to reach >100 seed/fruit remains. Smaller light fractions are completely sorted.

7 The following elements were quantified during our analyses (NR= number of remains; ml.: volume; sq: semiquantified): Mammal (NR); Mammal, charred/calcined (NR); Bird (NR); Bird, charred/calcined (NR); Fish (NR); Fish, charred/calcined (NR); Shell (NR); Microvertebrata (NR); Microvertebrata charred/calcined (NR); Tools/manuport (NR); Seed/Fruit (NR); Mineralized seed (NR); Chaff (NR); Straw (NR); Tuber (NR); Charcoal (NR); Other organic remains (NR); Organic concretion (NR); Daub (ml.); Daub with spikelet impression (NR); Daub with flat side (NR); Round mineral concretion (NR);

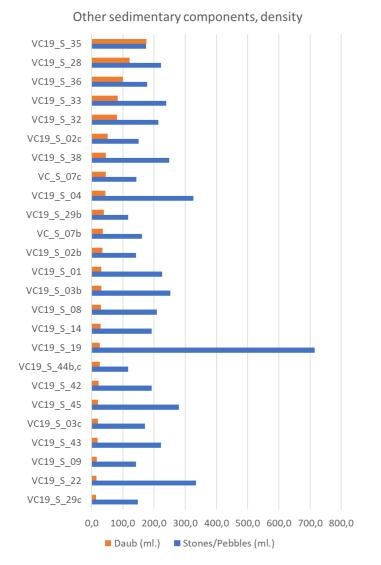
VC19 S 19 3 1 inorc

- **3** Proportions between the volume of 1 mm, 2 mm and 8 mm fractions for the samples analysed in this paper with indication of an outlier. (Diagram: Ferran Antolín)
- 4 Proportions between the volume of 1 mm, 2 mm and 8 mm fractions for all the samples of the 2019 campaign at Vrbjanska Čuka. Red dots correspond to samples obtained from oven/near oven contexts. (Diagram: Ferran Antolín)

Stone/Pebble (NR); Stone/Pebble (ml.); Pebble/Sand (ml.); Heavy mineral (NR); Other stones (NR); Quartz flake (NR); Flint flake (NR); Pottery (NR); Modern big roots (sq); Modern roots (sq). The data was inserted into a database in Excel.

First results of the campaign 2019

- 8 A summary of results is presented in Figures 3 to 8. From a sedimentological point of view, the heavy fraction of the average bulk sample shows ca. 35 % of small sized (1–2 mm), 45 % of medium-sized (2–8 mm), and 20 % of large-sized (>8 mm) components. One sample (VC19_S_19) does not follow this pattern and presents a very high proportion of large-sized elements (Fig. 3). When observing the most important sedimentary components (Fig. 5), this sample presented the largest concentration of pebbles/stones, which suggests it originates from a particular context (possibly a cooking area?). We compared this sample to other non-fully-analysed samples from Vrbjanska Čuka (Fig. 4) and we observed that oven contexts were often outside of the general sedimentological pattern, perhaps supporting the statement that sample 19 probably corresponds with a cooking area.
- 9 Animal remains show certain diversity: they tend to appear in all samples (only three of them did not yield any finds) in a mean density between ten and 15 remains per litre of sediment, and only occasionally are they found in densities above 25 remains per litre (Fig. 6). The samples of medium densities may represent what is known as background noise, the typical samples for the site in question that do not necessarily help us characterize specific activity areas, but multifunctional or post-depositionally affected areas. They usually contain a mixture of bones of larger mammals and microvertebrates, as well as shell fragments.
- 10 Large mammal remains and possibly clams are related to food preparation and consumption, and/or cleaning of the living space. None of the samples contained only charred fragments of large mammal bones to indicate food preparation, i. e. cooking or roasting meat *in situ*. A large number of bone fragments were charred, with colours going from black to grey, and there were also several calcinated fragments. This would correlate with low



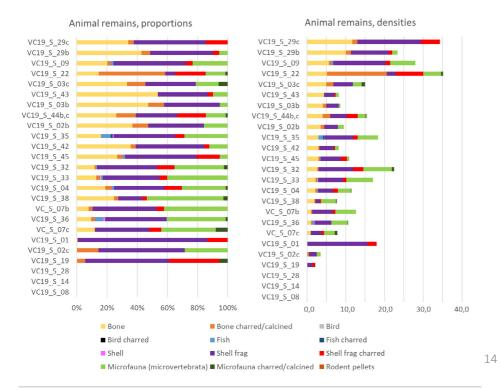
5 Density of daub and stone/pebbles per litre of sediment sieved. (Tab.: Ferran Antolín)

firing temperatures and/or short-lasting fires. Most of the samples contained a mixture of unburnt and charred fragments, so they probably accumulated as the consequence of cleaning of the living space. This is further supported by the fact that in most samples remains of several classes of vertebrates and molluscs are found as a mixture of burnt and unburnt specimens. Since it is not very likely that large mammals, fish, and clams were prepared for food together, they might represent refuse from various meals accumulated. Remains of birds are not necessarily related to food preparation, while fish remains likely entered the assemblage as food remains. Frogs, lizards, insectivores, rodents, and microgastropods supposedly have nothing to do with food preparation. Their presence might indicate the existence of storage facilities or natural fauna of the surroundings of the settlement. Their occurrence in the samples could indicate some mixing of material.

11 One sample stands out (VC19_S_35) due to the higher density of fish remains, and a second one (VC19_S_01) due to the dominance of shell remains. Among the samples showing higher density of remains, some follow the most common proportions, but sample VC19_S_29 shows a very low density of microvertebrates and seems to correspond with a pure consumption context. Sample S_22 also stands out due to the large amount of charred bones of large animals, shells, and microvertebrates.

12 The density of pottery and lithics is very low and we presume that the occurrence of pottery is not very informative (Fig. 7). Flint and quartz are rare and sometimes they appear in the same samples (i. e. VC19_S_35, S_32, S_01, S_08). It is remarkable that the sample (S_08) that presented higher densities in lithics did not yield any animal remains (knapping area?), while sample S_35 also showed a higher presence of fish remains and S_01 might be connected to the consumption of shells. In this sense it would be interesting to perform functional analyses of lithic tools found in these samples.

 Archaeobotanical remains were classified in the first instance into seed/ fruit, chaff (parts of the cereal ear that are not grain), and charcoal (Fig. 8).
Their density is, in comparison to most dry sites, very high. Low densities for
Vrbjanska are represented with around 10 remains/l (these probably reflect



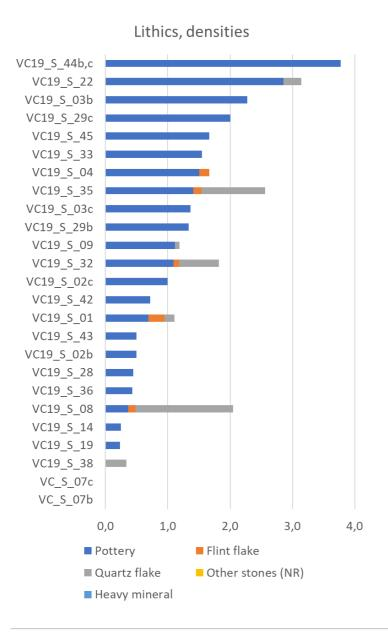
6 Porportions and density of animal remains found in the analysed samples ordered from lower (bottom) to higher (top) densities of bone (uncharred) finds. (Tab.: Ferran Antolín)

the so-called background noise), medium densities around 50 r/l, and high densities beyond 100 r/l. There is a dominant group of samples presenting a similar pattern of ca. 25 % of seed/fruit remains, 60 % of chaff, and 15 % of charcoal. Since an important part of the seed/fruit remains are not cereal grains, these can be considered as chaff-rich samples, particularly sample VC19 S 45. Chaff remains are typical on-site finds because glume wheats are best stored in spikelets (namely, in the glumes) and processed for the removal of glumes on a daily basis. The resulting by-product (chaff) is used as fuel, as animal fodder, and as tempering material for daub and pottery [17]. Since this sample was poor in daub remains (Fig. 5), we can establish that this is a clear by-product of dehusking which was possibly used as fuel or discarded near a fire, and in that way, it could get charred without completely turning into ashes. The organic fraction of sample VC19 S 09 was seed-rich and it also presented large densities of bone remains in the inorganic fraction and hence maybe reflects accumulation of garbage. Other bone-/shell-rich samples did not yield high densities of plant finds, which could be an indicator of specialized activity areas.

This short report was aimed at demonstrating that stratigraphic units may be described at a much more detailed level by incorporating micro-residue analyses and thus, complementing their stratigraphic position, colour, and texture with their composition in order to yield a more informed interpretation of their taphonomy. This knowledge may be used to classify samples based on activity areas or taphonomic pathways that affect their composition – thus, improving the chances of more accurate debates with further studies that can be made with the analysis of the remaining artefacts and ecofacts. The next steps involve the incorporation of additional samples from the 2019 to 2021 campaigns with the spatial evaluation of the data and their contextual analysis according to the functionality associated to each stratigraphic unit and house context.

Acknowledgements

15 We are thankful for the funding provided by the University of Basel in the framework of the Lehrgrabung Vrbjanska Čuka.



7 Density of pottery, flint, and quartz tools found per sample ordered per density of pottery finds. (Tab.: Ferran Antolín)

References

Allison 1999 [↗]

P. Allison, Introduction, in: P. Allison (Ed.), The Archaeology of Household activities (London 1999) 1–29

Angeleski 2012 [↗]

S. Angeleski, The Early and Middle Neolithic in Macedonia. Links with the neighbouring areas (Oxford 2012)

Antolín et al. 2020

F. Antolín – A. Sabanov – G. Naumov – R. Soteras, Crop choice, gathered plants and household activities during the beginnings of farming in the Pelagonia valley (North Macedonia), Antiquity, 2020

Bailey 2000 [↗]

D. W. Bailey, Balkan Prehistory. Exclusion, Incorporation and Identity (London 2000)

Barker 1975 [↗]

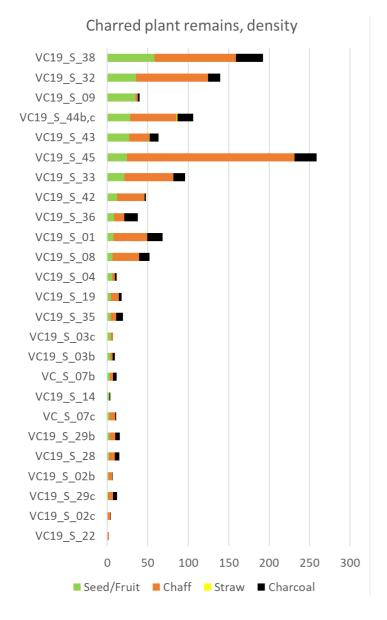
G. Barker, Early Neolithic Land Use in Yugoslavia. ProcPrehistSoc 41, 1975, 85–104

Brönnimann et al. 2020

D. Brönnimann – G. Lassau – P. Rentzel – H. Rissanen – B. Röder – N. Spichtig, The Hidden Midden: Geoarchaeological investigation of sedimentation processes, waste disposal practices, and resource management at the La Tène settlement of Basel-Gasfabrik (Switzerland). Geoarchaeology n/a, 2020

Chapman 1999

J. Chapman, Deliberate house-burning in the prehistory of central and eastern Europe, Glyfer och Arkeologiska Rum-en Vänbok, 1999, 113–116



8 Densities of charred plant remains classified per type of remain. (Tab. Ferran Antolín)

Draşovean et al. 2017

F. Draşovean – W. Schier – A. Bayliss – B. Gaydarska – A. Whittle, The Lives of Houses. Duration, Context, and History at Neolithic Uivar, Romania, European Journal of Archaeology 20, 2017, 636–662

Fidanoski 2019

L. Fidanoski, The beginning of the end. The story of the Neolithisation of North Macedonia. Eurasian Prehistory 15, 2019, 163–212

Hopf 1960

M. Hopf, Untersuchungsbericht über Kornfunde aus Vrsnik. Recueil du Musée National de Stip 2, 1960, 41–45

Ingold 2000 [↗]

T. Ingold, The perception of the environment. Essays on livelihood, dwelling and skill (London 2000)

Kenward et al. 1980

H. Kenward – A. Hall – A. Jones, A tested set of techniques for the extraction of plant and animal macrofossils from waterlogged archaeological deposits, Science and Archaeology 22, 1980, 3–15

Kuijt 2018 [↗]

I. Kuijt, Material Geographies of House Societies: Reconsidering Neolithic Çatalhöyük, Turkey, CambrAJI 28, 2018, 565–590

Naumov 2015 7

G. Naumov, The Early Neolithic communities in Macedonia, ARozhl 67, 2015, 331–355

Naumov 2016a

G. Naumov, Among Wetlands and Lakes. The Network of Neolithic Communities in Pelagonia and Lake Ohrid, Republic of Macedonia, in:

K. Bacvarov – R. Gleser, (Eds.), Southeast Europe and Anatolia in Prehistory. Essays in Honour of Vasil Nikolov on his 65th Anniversary (Bonn 2016) 175–188

Naumov 2016b 7

G. Naumov, Tell communities and wetlands in Neolithic Pelagonia, Republic of Macedonia, Documenta Praehistorica 43, 2016, 327–342

Naumov et al. 2021

G. Naumov – A. Mitoski – H. Talevski – J. Anvari – M. Przybila – D. Stojanovski – F. Antolín – A. Sabanov – I. Živaljević – V. Dimitrijević – J. Gibaja – N. Mazzucco – G. Milevski – N. Dumurđanov – J. Pendić – Z. Blažeska – S. Stefanović, Early Neolithic tell of Vrbjanska Čuka in Pelagonia, PZ, 2021

Portillo Ramirez – Matthews 2020

M. Portillo Ramirez – W. Matthews, Investigating use of space and humananimal interactions in agricultural built environments. The geo-ethnoarchaeology of livestock dung, Proceedings of the 11th International Congress on the Archaeology of the Ancient Near East (Wiesbaden 2020) 497–508

Souvatzi 2008 [↗]

S. Souvatzi, Household dynamics and variability in the Neolithic of Greece. The case for a bottom-up approach, in: D. W. Bailey – A. Whittle – D. Hofmann (Eds.), Living well together? Settlement and materiality in the Neolithic of South-East and Central Europe (Oxford 2008) 17–27

Spasić – Živanović 2015 7

M. Spasić – S. Živanović, Foodways architecture. Storing, processing and dining structures at the Late Neolithic Vinča culture site at Stubline, Documenta Praehistorica 42, 2015

Ullah et al. 2015

I. Ullah – P. R. Duffy – E. B. Banning, Modernizing Spatial Micro-Refuse Analysis. New Methods for Collecting, Analyzing, and Interpreting the Spatial Patterning of Micro-Refuse from House-Floor Contexts. Journal of Archaeological Method and Theory 22, 2015, 1238–1262

Twiss et al. 2009

K. C. Twiss – A. Bogaard – M. Charles – J. Henecke – N. Russell – L. Martin –
G. Jones, Plants and Animals Together. Interpreting Organic Remains from
Buildung 52 at Catalhöyük, Current Anthropology 50, 2009, 885–895

Vandorpe – Jacomet 2007

P. Vandorpe – S. Jacomet, Comparing different pre-treatment methods for strongly compacted organic sediments prior to wet-sieving: a case study on Roman waterlogged deposits, Environmental Archaeology 12, 2007, 207–214

van der Veen – Fieller 1982

M. van der Veen – N. Fieller, Sampling Seeds, JASc 9, 1982, 287–298

Wilk – Rathje 1982

R. R. Wilk – W. L. Rathje, Archaeology of the Household. Building a Prehistory of Domestic Life, American Behavioral Scientist Beverly Hills, Cal 25, 1982, 617–724

Endnotes

- [1] Allison 1999; Ingold 2000; Souvatzi 2008; Wilk Rathje 1982.
- [2] I. e. Draşovean et al. 2017; Kuijt 2018; Twiss et al. 2009.

[3] Barker 1975.

- [4] Angeleski 2012; Naumov 2016a.
- [5] Naumov 2015.
- [6] Naumov 2016b.
- [7] I. e. Fidanoski 2019.

- [9] Antolín et al. 2020; Hopf 1960; Naumov et al. 2021.
- [10] Portillo Ramirez Matthews 2020; Spasić Živanović 2015.
- [11] Fidanoski 2019.
- [12] Ullah et al. 2015.
- [13] Brönnimann et al. 2020.
- [14] Following Vandorpe Jacome 2007.
- [15] Kenward et al. 1980.
- [16] van der Veen Fieller 1982.
- [17] See i. e. Naumov et al. 2021.

^[8] Bailey 2000; Chapman 1999.

Authors

Prof. Dr. Ferran Antolín German Archaeological Institute & IPNA/IPAS, University of Basel, Division of Natural Science Im Dol 2–6 14195 Berlin Germany ferran.antolin@dainst.de ORCID-iD: https://orcid.org/0000-0002-0533-5788 [¬] ROR: https://ror.org/041qv0h25 [¬]

Prof. Dr. Vesna Dimitrijević Department of Archaeology, Faculty of Philosophy, University of Belgrade, Laboratory for Bioarchaeology vesna.dimitrijevic@gmail.com ORCID-iD: https://orcid.org/0000-0001-8121-5457 7 ROR: https://ror.org/02qsmb048 7

Dr. Goce Naumov Center for Prehistoric Research/Goce Delčev University Skopje/Štip North Macedonia goce.naumov@ugd.edu.mk ROR: https://ror.org/058q1cn43 ⁷

Amalia Sabanov Deparment of Archaeology, Faculty of Philosophy, University of Belgrade, Laboratory for Bioarchaeology Čika Ljubina 18–20 Belgrade Serbia amaliasabanov@gmail.com ORCID-iD: https://orcid.org/0000-0001-6056-8472 ⁷

ROR: https://ror.org/02qsmb048 [↗]

Raül Soteras German Archaeological Institute, Division of Natural Science Im Dol 2–6 14195 Berlin Germany raul.soteras@dainst.de ROR: https://ror.org/041qv0h25 [¬]

Metadata

Title/*title:* Prilep, North Macedonia. House taskscapes in the Early Neolithic of the Pelagonia Valley: micro-refuse analyses. First results of the Campaign 2019 Band/*issue*: e-Forschungsberichte 2021-2

Bitte zitieren Sie diesen Beitrag folgenderweise/*Please cite the article as follows:* F. Antolin – V. Dimitrijević – G. Naumov – A. Sabanov – R. Soteras, Prilep, North Macedonia. House taskscapes in the Early Neolithic of the Pelagonia Valley: micro-refuse analyses. First results of the Campaign 2019, eDAI-F 2021-2, § 1–15, https://doi.org/10.34780/81da-4u1g

Copyright: CC-BY-NC-ND 4.0

Online veröffentlicht am/*Online published on*: 17.12.2021 DOI: https://doi.org/10.34780/81da-4u1g URN: https://nbn-resolving.org/urn:nbn:de:0048-efb.v0i2.1022.6

Schlagworte/*keywords*: Activity analysis, Archaeobotany, Archaeozoology, Neolithic Bibliographischer Datensatz/*Bibliographic reference:* https://zenon.dainst. org/Record/002061836